
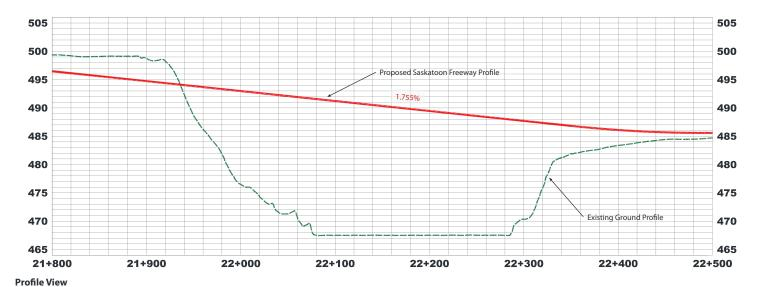


## **SOUTH SASKATCHEWAN RIVER CROSSING**

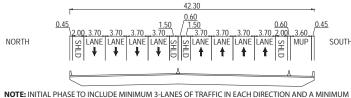


Plan View





**Key Plan** 



NOTE: INITIAL PHASE TO INCLUDE MINIMUM 3-LANES OF TRAFFIC IN EACH DIRECTION AND A MINIMU OF ONE LANE IN EACH DIRECTION ALLOCATED TO MULTI-USE PATH. THE ULTIMATE CROSS SECTION COULD INCLUDE A MAXIMUM OF 5-LANES OF TRAFFIC IN EACH DIRECTION.

**Ultimate Typical Bridge Cross Section**